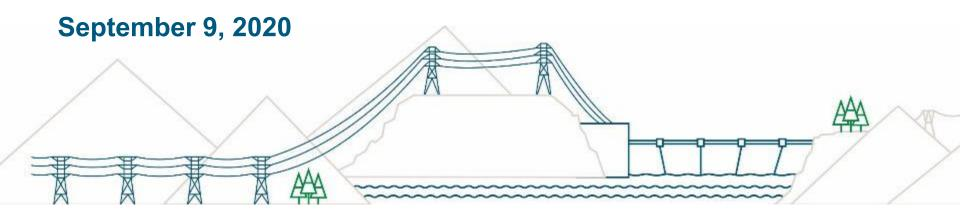
Site C Clean Energy Project

Regional Community Liaison Committee Project Briefing









On Dam Site Construction Update

Diversion

Tunnels and gates
Cofferdam removal/inlet and outlet
Rock berm and stage 2 cofferdams
Debris booms

Other Main Civil Works

Core trench & earthfill dam RCC

Powerhouse and Spillway

Powerhouse concrete placement


Penstock installation

Powerhouse structural steel placement

- 85th Avenue Industrial Lands & till conveyor
- Worker Accommodation









Testing Diversion Tunnel Gates











Outlet Coffer Dam


























































Worker Accomodation













Off Dam Site Construction Update

- Transmission Work
- Highway 29 realignment
- Portage Mountain Quarry
- Hudson's Hope Shoreline Protection
- Reservoir clearing work









Construction Schedule Start to Finish

Lynx Creek – 8 km Dry Creek - 1.5 km Farrell Creek - 2 km Farrell Creek East - 3 km 2019 to 2023 2020 to 2022 2020 to 2023 2021 to 2023

 Halfway River – 4 km
 2018 to 2023

 Cache Creek West – 4 km
 2018 to 2021

 Cache Creek East – 6 km
 2019 to 2023







Highway 29 realignment - Cache Creek West





Highway 29 realignment - Halfway River approach





Highway 29 realignment - Halfway River
























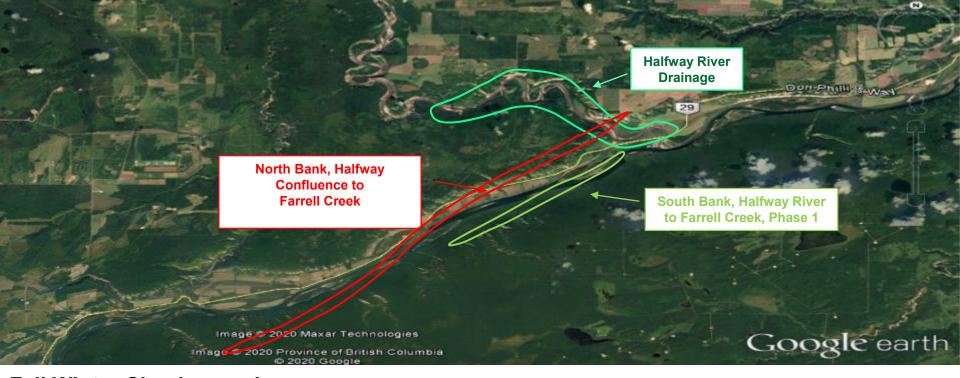
Area 4 Aggregate Stockpile











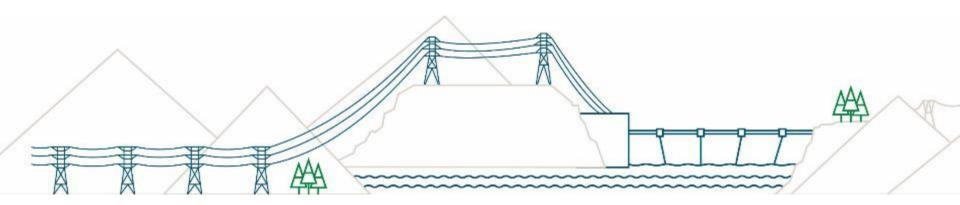
Fall Winter Clearing work:

- Halfway River Drainage
- Western Reservoir South Bank, HR to FC Phase 1
- Western Reservoir North Bank, HR to FC



EAC Amendment Update

Shanna Mason





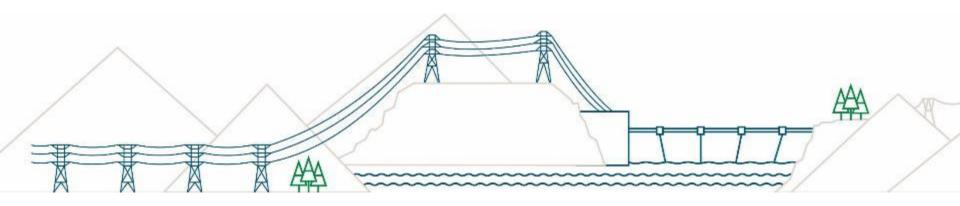
EAC Amendments Update

EAC Amendments Issued		EAC Amendments In Progress		Anticipated EAC Amendments	
1)	Generating Station and Spillway design changes		Halfway River East Borrow Source – for reservoir clearing	1)	85th Avenue Industrial Lands – Hauling material to dam site area
2)	Highway 29 – Halfway River Bridge design change		access road construction		
3)	Use of West Pine Quarry as a materials source for Highway 29 realignment and Hudson's Hope berm				
4)	Selective use of machinery to clear in riparian areas				
5)	Worker Accommodation Expansion				
6)	Highway 29 Cache Creek – Revised Alignment				
7)	Highway 29 design changes: Dry, Farrell and Lynx Creek Crossings				



Mitigation Update

Nancy Pepper







Jobs and business opportunities



Employment statistics

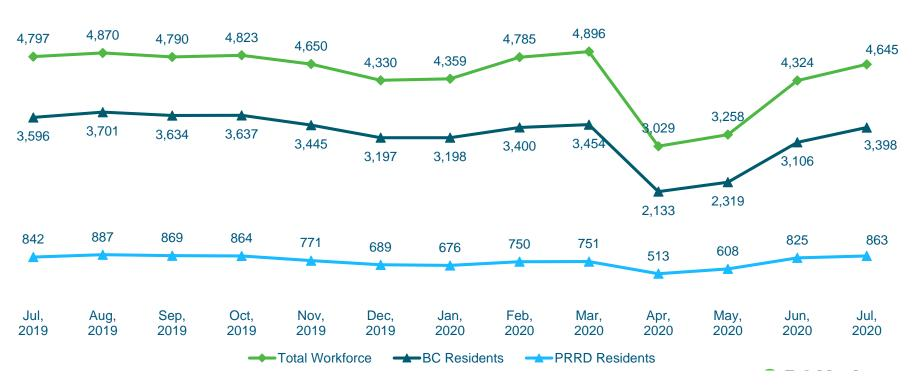
Note: The July workforce numbers reflect the May 14 decision to gradual resume construction activities on the dam site

- BC Hydro requires all major contractors to report employment information.
- Total of 4,645 workers in July 2020; 3,398 from B.C (73%). Total of 863 workers from PRRD (22%).

Site C Employment Statistics – July 2020							
	# of Total Workers	# of BC Primary Residents	% of BC Workers				
Construction and Environmental Contractors	3,908	2,715	69%				
Engineers and Project Team	737	683	93%				
Total Workforce	4,645	3,398	73%				



Site C jobs snapshot (July 2020)



2020 Q2 Regional Business Participation

Companies engaged by BC Hydro and Site C contractors to provide goods & services in relation to Site C construction between April – June 2020

Community	Number of Businesses	Community	Number of Businesses	
Cecil Lake	1	Pink Mountain	1	
Charlie Lake	23	Pouce Coupe	4	
Chetwynd	58	Prince George	37	
Dawson Creek	43	Rolla	1	
Fort Nelson	1	Rose Prairie	2	
Fort St. John	478	Taylor	7	
Hudson's Hope	12	Tumbler Ridge	2	
Mackenzie	3	Wonowon	1	
Moberly Lake	17			
	Total	691		



